# Conservation considerations revealed by the movements of post-nesting green turtles from the Republic of the Marshall Islands<sup>\*</sup>

DENISE M. PARKER<sup>†1</sup>, GEORGE H. BALAZS<sup>2</sup>, KAREN FRUTCHEY<sup>3</sup>, EMMA KABUA<sup>4</sup>, MATYLENE LANGIDRIK<sup>5</sup>, KETTY BOKTOK<sup>5</sup>

<sup>1</sup>Joint Institute for Marine & Atmospheric Research, University of Hawaii, NOAA, Northwest Fisheries Science Center, Newport Lab, 2032 Southeast Oregon State University Drive, Newport, Oregon, 97365, USA

<sup>2</sup>National Oceanic and Atmospheric Administration, Inouye Regional Center, National Marine Fisheries Service, Pacific Islands Fisheries Science Center, 1845 WASP Boulevard, Building 176, Honolulu, Hawaii, 96818, USA

<sup>3</sup>Joint Institute for Marine & Atmospheric Research, University of Hawaii, NOAA, Inouye Regional Center, National Marine Fisheries Service, Pacific Islands Regional Office, 1845 WASP Boulevard, Building 176, Honolulu, Hawaii, 96818, USA

<sup>4</sup>Marshall Islands Marine Resources Authority, P.O. Box 860, Majuro, MH 96960, RMI

<sup>5</sup>Women United Together Marshall Islands, P.O. Box 195, Majuro, MH 96960, RMI

**Abstract**— In 2007, five adult female green turtles (*Chelonia mydas*) nesting at Erikub Atoll, Republic of the Marshall Islands (RMI), were satellite tagged and tracked to various parts of the Pacific. The turtles' travels ranged between approximately 2800 and 6900 km and showed different behaviors – directed travel and pelagic travel. The turtles traveled through multiple Exclusive Economic Zones (EEZs) in both the North and South Pacific and final positions were recorded near Palawan Island, Philippines; Tarawa, Republic of Kiribati; Bikini Atoll, RMI; South of Pohnpei, Federated States of Micronesia, and pelagic waters east of Mili Atoll, RMI. This study shows the international connectivity of green turtles nesting in this area and the results can be used to exchange information and enhance regional conservation efforts between nations that share these endangered and culturally important turtle resources.

### Introduction

Conserving living marine resources is an important part of the multicultural group of people of the Pacific Islands. In the Republic of the Marshall Islands (RMI) sea turtles are legally used for food and have significant cultural and natural resource importance (Tobin 1952, FFA, Rudrud et al. 2007). The Republic of the Marshall Islands comprises 24 atolls located in the North Pacific (Figure 1). The main nesting sites for green turtles are on the atolls of Bikar, Jemo, and Erikub. There is also nesting on other northern RMI atolls; however, there is little information on nesting populations in the Marshall islands (Kabua and Edwards 2010). At Ulithi Atoll, Federated States of Micronesia (FSM) located west of RMI, returns from a flipper tagging program and satellite tracking of post-nesting turtles indicated travels from Ulithi, mainly north and west to southern

<sup>\*</sup> Citation: Parker, D.M., G.H. Balazs, K. Frutchey, E. Kabua, M. Langridrik & K. Boktok. 2015.

Conservation considerations revealed by the movements of post-nesting green turtles from the Republic of the Marshall Islands, *Micronesica* 2015-03, 9 pp. Published online 31 October 2015. http://micronesica.org/volumes/2015

Open access; Creative Commons Attribution-NonCommercial-NoDerivs License.

<sup>&</sup>lt;sup>†</sup> Corresponding author.

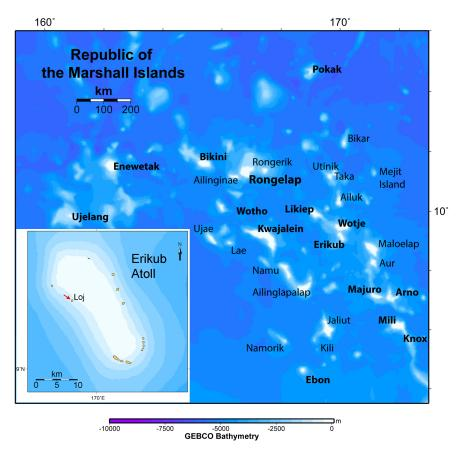


Figure 1. Map of Republic of the Marshall Islands – major atolls labeled. Inset map of Erikub Atoll, Republic of the Marshall Islands. Loj island, the nesting site where turtles were satellite-tagged, is indicated by red arrow.

Ryukyu Islands of Japan and the Philippines (Kolinski et al. 2014). Since a regular flipper tagging program has not been established in RMI, satellite transmitters were deployed on RMI turtles to learn about the distribution of the green turtles that nest on atolls in that area. The main questions we were interested in answering were: Would the turtles 1) travel short distances and stay within the RMI group of atolls like Hawaiian green turtles (Balazs 1994, Balazs & Ellis 1996) or 2) travel through international waters similar to post-nesting migrations like those seen from the Ulithi, FSM tracks (Kolinski et al. 2014) and post-nesting satellite tracking from Rose Atoll, American Samoa (Craig et al. 2004).

## **Materials and Methods**

#### STUDY AREA

Erikub Atoll is an uninhabited coral atoll approximately 8.5 km south of Wotje Atoll in the RMI. The atoll covers an area of 230 km<sup>2</sup> and consists of six small islands with a total land area of approximately 1.5 km<sup>2</sup> (Figure 1, inset). The nesting area within the atoll was located on Loj (9° 9.497' N 169° 56.761' E). Loj is roughly 0.1 km<sup>2</sup> in size and mostly covered in vegetation with a sand and coral rock beach rimming the north, south and east sides of the island.

## PROCEDURES

Telonics, Inc. (Mesa, Arizona) ST-20 model A-1010 ARGOS-linked satellite transmitters were attached to the carapaces of five adult female green turtles nesting on Loj, Erikub Atoll during July 23-24, 2007; attachment was done with polyester surfboard resin and fiberglass using a protocol similar to Balazs et al. (1996). Curved carapace length (CCL) was measured to the nearest 0.1 cm and Inconel alloy flipper tags were applied to each turtle.

Duty cycle for each transmitter was programmed as 6 hrs on, 48 hrs off. Positional and location accuracy data were collected and processed using Least square analysis by Argos and provided by email to the authors (CLS-America, Inc. 2008, Boyd & Brightsmith 2013). Decisions for determining an unacceptable, therefore excluded, position were based on the following criteria: 1) a position was located on land once the turtles left Erikub, 2) the speed traveled between two locations was over 5 km/hr, or 3) two adjacent positions during the 6-hr collection period created a turn angle greater than 90 degrees. Distance traveled was computed using the best daily location and the great circle equation with the WGS84 ellipsoid (Bowditch 1995, Wessel & Smith 1998). Speed (km hr-1) was calculated as the distance traveled between adjacent positions divided by the time spent traveling that distance. Speed over the total track was averaged, and the mean speed of transit was recorded. When available, Location Codes (LC) of 1, 2, or 3 were used for distance and speed calculations; when unavailable, distance and speed were calculated using positions closest to noon UTC (Coordinated Universal Time) after unacceptable positions had been removed. The final location or end point of a track was determined either by the last Argos position or when positional locations clustered in one general area for more than 1 month. The earliest date at an end point was considered the end date for distance and speed calculations. The satellite tag also transmitted percent time underwater.

#### Results

The five satellite-tagged turtles, ranging in size from 96.2 - 105.4 cm CCL, stayed near Erikub Atoll for up to 54 days following tag deployment before leaving the atoll (Figure 2, Table 1). The total duration of the satellite tags ranged from 162 to 345 days. The mean speed of travel for the turtles ranged between 0.8 and 2.0 km hr-1(Table 1). When transmitters stopped, only 3 turtles, ID 40703, 40728, and 40719, had spent time in nearshore habitats (within 2 km), with times ranging from 13-196 days (Table 1). All tags recorded a range of 75-98% time spent underwater throughout the life of the tag, with average time underwater between 75-95% when pelagic and 90-98% when in neritic habitat (PIFSC unpub. data). Due to the limited amount of data, a test of statistical significance for the percent time spent underwater between pelagic and neritic was not done.

Turtle Loj2 (ID 40719) migrated westward to the Philippines (Figure 3). After Loj2 left Erikub, she spent 95 days traveling west across the Pacific through the Commonwealth of the Northern Mariana Islands (CNMI) passing north of Saipan, before reaching the coast of the Philippines. Loj2 then spent 48 days traveling along the coast of Luzon Island, through the San Bernardino Strait and the Sibuyan and Sulu Seas to stop near Palawan Island. Turtle Loj1 (ID 40728) traveled to Tarawa, Republic of Kirbati (Figure 4), spending 73 days traveling south through the Ratak group of RMI and Northern Kiribati getting there. The other three turtles had extended pelagic residency and all traveled south through the Ratak group of RMI and into the Republic of Kiribati before traveling to different areas. Both Loj3 and Loj4 (ID 40703 and 40605, respectively) spent time in the South Pacific. Loj3 spent 163 days traveling in the North and South Pacific before the transmitter ended after 13 days near Bikini Atoll (Figure 5). Loj4 spent 115 days traveling before ending 100 km south of Pohnpei, FSM (Figure 6). The track for turtle Loj5 (ID 40702) ended east of the islands of RMI and Republic of Kiribati in pelagic waters after 229 days at sea (Figure 7, Table 1).

Argos ID	40728	40719	40703	40605	40702
Flipper Tags - Other ID	R3 1201 R3 1202 "Loj1"	R3 1203 R3 1204 "Loj2"	R31205 R31206 "Loj3"	R3 1207 R3 1208 "Loj4"	R31209 R31210 "Loi5"
Curved Carapace Length, cm	100.0	105.4	96.2	99.9	100.5
Final Date	3/13/08	7/2/08	2/24/08	12/23/07	8/27/08
Final Location	Tarawa, Kiribati 1.5N 173.0E	Palawan, Philippines 10.8N 119.2E	Bikini, RMI 11.5N 165.4E	Pohnpei, FSM 5.8N 158.3E	East of RMI 6.6N 179.2E
Travel Distance km	2,795	6,935	6,739	4,039	4,212
Speed of Travel km/hr	1.6	2.0	1.7	1.5	0.8
Days at Erikub	43	54	38	47	49
Days Pelagic	73	95	164	115	229
Days at Final Location	118	196** (148)	13	0	0
Total Days Transmitting	234	345	215	162	278

Micronesica 2015-03

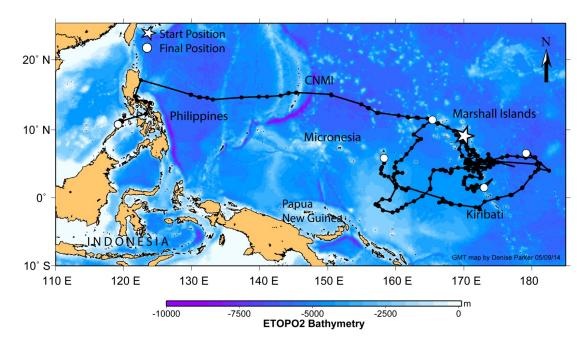


Figure 2. 2007-2008 post-nesting movement of five green turtles from Erikub Atoll, Republic of the Marshall Islands.

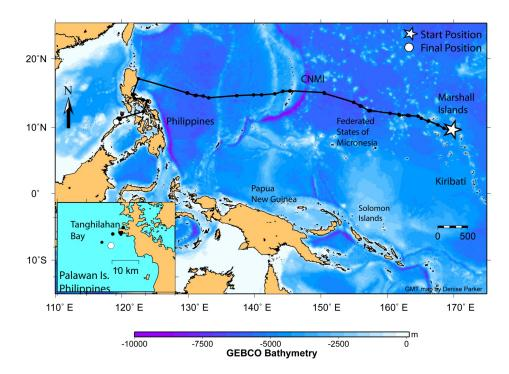


Figure 3. 2007-2008 post-nesting movement of a 105 cm CCL green turtle ID 40719, "Loj2", from Erikub Atoll, Republic of the Marshall Islands to Palawan Island, Philippines. Loj2 traveled a total distance of 6,935 km, in the 345 days the satellite tag transmitted.

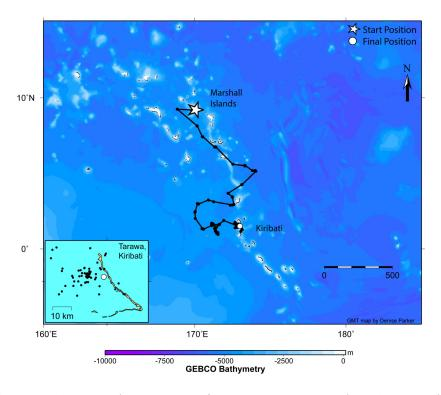


Figure 4. 2007-2008 post-nesting movement of a 100 cm CCL green turtle ID 40728, "Loj1", from Erikub Atoll, Republic of the Marshall Islands to Tarawa, Kiribati. Loj1 traveled a total distance of 2,795 km, in the 234 days the satellite tag transmitted.

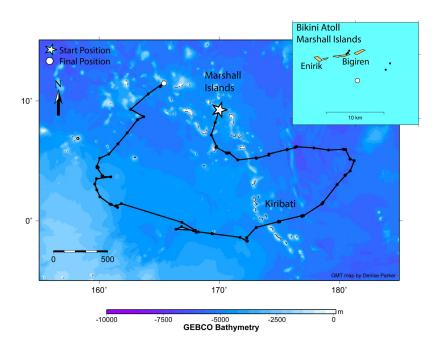


Figure 5. 2007-2008 post-nesting movement of a 96 cm CCL green turtle ID 40703, "Loj3", from Erikub Atoll, Republic of the Marshall Islands to the southern islands of Bikini Atoll. Loj3 traveled a total distance of 6,739 km, in the 215 days the satellite tag transmitted.

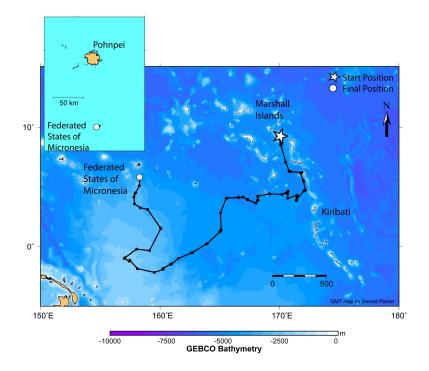


Figure 6. 2007 post-nesting movement of a 100 cm CCL green turtle ID 40605, "Loj4", from Erikub Atoll, Republic of the Marshall Islands to Pohnpei, Federated States of Micronesia. Loj4 traveled a total distance of 4,039 km, in the 162 days the satellite tag transmitted.

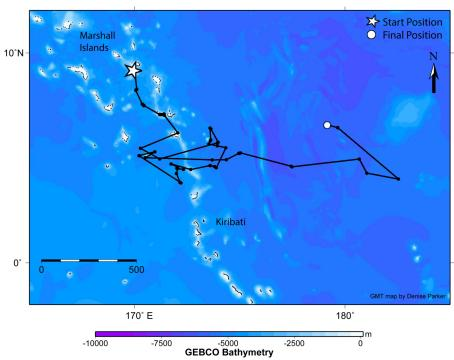


Figure 7. 2007-2008 post-nesting movement of a 101 cm CCL green turtle ID 40702, "Loj5", from Erikub Atoll, Republic of the Marshall Islands to pelagic waters east of Erikub. Loj5 traveled a total distance of 4,212 km, in the 278 days the satellite tag transmitted.

#### Discussion

The movements of the five satellite tracked RMI nesters highlight the international range of green turtles in the Western Pacific as they traveled through the nations of RMI, Republic of Kiribati, FSM, and the Philippines as well as the US territory of CNMI and international waters. The post-nesting turtles showed two distinct patterns of travel: 1) directed travel toward a neritic foraging area and 2) extended pelagic residency with little time spent in neritic habitat. Two turtles traveled directly to neritic areas and settled into potential foraging areas. Turtle Loj2 traveled directly to the Philippine Islands and moved along the coastline of Luzon Island to get to Palawan Island where the turtle spent 6 months before the tag stopped transmitting (Figure 3). While Philippine laws protect sea turtles, the area of the South China Sea around Palawan is a contested area and sea turtles are subject to illegal harvest from this area (Yotsukura 2012, Sun.Star 2014, Yeh et al. 2014). The tag on Loj2 stopped likely due to battery exhaustion. Turtle Loj1 traveled directly to Tarawa, an important atoll in Kiribati and home 50,182 people as of 2010, approximately half of the total human population of Kiribati (Wikipedia 2015). Kiribati is an island nation that legally protects sea turtles and their eggs throughout their waters. Loj1 spent four months on the slopes of western reef edge of Tarawa (Figure 4) and its tag also likely stopped due to battery exhaustion.

Two turtles, Loj3 and Loj4, spent more than 3 months traveling throughout the Pacific before the transmitters stopped near neritic foraging areas (Figure 5 and 6). It is interesting to note that both of these turtles crossed the equator spending time traveling through both South Pacific and North Pacific waters. The turtle Loj5 stayed pelagic for over 200 days (Figure 7). We suggest that perhaps this pelagic behavior is similar to the pelagic behavior noted in other green turtles near Japan and the East Pacific green turtle (Hatase et al. 2006, Senko et al. 2010, Seminoff & Zárate 2008), and stable isotope studies should be done to confirm pelagic foraging behavior in this population. While turtles that spend more time in pelagic waters may be vulnerable to international fishing pressure due the extended time they are spending in the open ocean traveling through the different island nations, those turtles settling into neritic foraging areas may be more vulnerable to fishing pressure due constant interaction with local small-scale coastal fisheries. Kolinski et al. (2014) suggests that outreach is needed to raise awareness of turtles as a shared resource in the international community and we feel our data support this suggestion showing variability in the behavior of the green turtles that nest in RMI. More research on the nesting populations of RMI is also needed as Erikub is only one small area where nesting occurs and the study of turtles nesting on other atolls could increase understanding of movement and habitat use of the green turtle within the Marshall Islands and the Western Pacific.

#### Acknowledgements

We thank Marshall Islands Marine Resources Authority, Women United Together in the Marshall Islands and National Oceanic and Atmospheric Administration, Pacific Islands Regional Office for their assistance in attaching the satellite tags. We thank N. Atkins, J. Cruce, M. Rice, L. Sullivan, and T. Work for useful comments on early versions, M. McCoy for edits on a later version and M. Gawel and J.C. Mangel for their thoughtful reviews.

## References

- Balazs, G.H. 1994. Homeward bound: satellite tracking of Hawaiian green turtles from nesting beaches to foraging pastures. In: Schroeder, B.A., & Witherington, B.E. (Comps.), Proceedings of the 13th Annual symposium on sea turtle biology and conservation, Dept. of Commerce NOAA Tech. Memo. NMFS-SEFSC-341: 205-208.
- Balazs, G.H. & Ellis, D.M. 1996. Satellite telemetry of migrant male and female green turtle breeding in the Hawaiian Islands. In: F.A. Abreu-Grobois, R. Briseño, R. Márquez, & L. Sarti (Comps.), Proceedings

of the 18th International Sea Turtle Symposium, 16th Proceedings Supplement, Dept. of Commerce NOAA Tech. Memo. NMFS-SEFSC-436: 281-283.

- Balazs, G.H., R.K. Miya & S.C. Beavers. 1996. Procedures to attach a satellite transmitter to the carapace of an adult green turtle, *Chelonia mydas*. In : J.A. Keinath, B.E. Barnard, J.A. Musick, & B.A. Bell (Comps.) Proceedings of the 15th Annual Symposium on Sea Turtle Biology and Conservation, Dept. of Commerce NOAA Tech. Memo. NMFS-SEFSC-387:21-26.
- Bowditch, N. 1995. The American practical navigator: An epitome of navigation. National Imagery and Mapping Agency. Publ. No. 9. Bethesda, Maryland.
- Boyd, J.C. & D.J. Brightsmith. 2013. Error properties of Argos satellite telemetry locations using Least Squares and Kalman filtering. PLoS ONE 8(5): e63051, doi:10.1371/journal.pone.0063051.
- CLS-America, Inc. 2008. Argos system data sent via CD and Email. Information can be found at: http://www.argos-system.org 1441 McCormick Drive, Suite 1050, Largo, Maryland 20774.
- Craig, P., D. Parker, R. Brainard, M. Rice & G. Balazs. 2004. Migrations of green turtles in the central South Pacific. 6 pp. Biological Conservation 116 (2004) 433-438.
- Forum Fisheries Agency (FFA). 2014. Marshall Islands Fisheries Legislation. Available from: http://www.spc.int/coastfish/Countries/marshalls/marshall.leg.ffa.pdf Downloaded 14 October 2014.
- Hatase, H., K. Sato, M. Yamaguchi, K. Takahashi & K. Tsukamoto. 2006. Individual variation in feeding habitat use by adult female green sea turtles (*Chelonia mydas*): are they obligately neritic herbivores? Oecologia 149:52-64.
- Kabua, E.N. & F. Edwards. 2010. Republic of the Marshall Islands (RMI) sea turtle legislation review. SPREP/CMS Report. 9 p.
- Kolinski, S.P., J. Cruce, D.M. Parker, G.H. Balazs & R. Clarke. 2014. Migrations and Conservation Implications of Post-Nesting Green Turtles from Gielop Island, Ulithi Atoll, Federated States of Micronesia. Micronesica 2014-04, 9 pp. Published online 30 March 2015. http://micronesica.org/volumes/2014.
- Rudrud, R.W., J.W. Kroeker, H.Y. Leslie & S.S. Finney. 2007. The sea turtle wars: Culture, war and sea turtles in The Republic of the Marshall Islands. SPC Traditional Marine Resource Management and Knowledge Information Bulletin #21:3-29.
- Seminoff, J.A. & P. Zárate. 2008. Satellite-tracked migrations by Galápagos green turtles and the need for multinational conservation efforts. Current Conservation issue 2.2: 11-12.
- Senko, J., M.C. Lopez-Castro, V. Koch & W.J. Nichols. 2010. Immature East Pacific Green Turtles (*Chelonia mydas*) Use Multiple Foraging Areas off the Pacific Coast of Baja California Sur, Mexico: First Evidence from Mark-Recapture Data1 Pacific Science 64(1):125–130 doi: 10.2984/64.1.125.
- Sun.Star. 2014. "Chinese vessel carrying turtles seized in Palawan, Philippines" Sun.Start by Sunnex/SDR/With AP and PNA reports. 7 May 2014: <u>http://www.sunstar.com.ph/breaking-news/2014/05/07/chinese-vessel-carrying-turtles-seized-palawan-341696</u>, accessed 17 June 2014.
- Tobin. J.E. 1952. Land Tenure in the Marshall Islands. Atoll Research Bulletin. No.11, 42 pp
- Wessel, P. & W. H.F. Smith. 1998. New, improved version of the Generic Mapping Tools released, EOS Trans. AGU 79 (47):579.
- Wikipedia contributors, "Tarawa," Wikipedia, The Free Encyclopedia, https://en.wikipedia.org/w/indes.php?title=Tarawa&oldid=679575143, accessed July 14, 2015.
- Yeh, F.C., G.H. Balazs, D.M. Parker, C.K. Ng & H. Shi. 2014. Novel use of satellite tracking as a forensic tool to determine foraging ground of a rescued green turtle (*Chelonia mydas*). Marine Turtle Newsletter 142:1-3.
- Yotsukra, M. 2012. "Manila battles poachers of endangered sea turtles." *AJW by The Asahi Shimbun RSS*: 13 March 2012: http://ajw.asahi.com/article/asia/around\_asia/AJ201203130007, accessed 17 June 2014.

Received 07 Jan. 2015, revised 02 Oct. 2015.